

Using Drone Technology as a Marketing Tool

Technical Services



Shaun Dodson | Manager

Shaun.Dodson@GeorgiaEMC.com




Tim Bono | Landscape Architect

Tim.Bono@GeorgiaEMC.com




ASSISTS COMMUNITIES IN IDENTIFYING, ANALYZING, PLANNING AND MARKETING THEIR INDUSTRIAL AND COMMERCIAL PROPERTIES

- Building and Site Listings
- Geographic Information System (GIS) mapping services
- Aerial photography
- Site planning
- 3D Modeling
- Drone Footage



AERIAL PHOTOGRAPHY BEFORE DRONES









Marketing Videos:

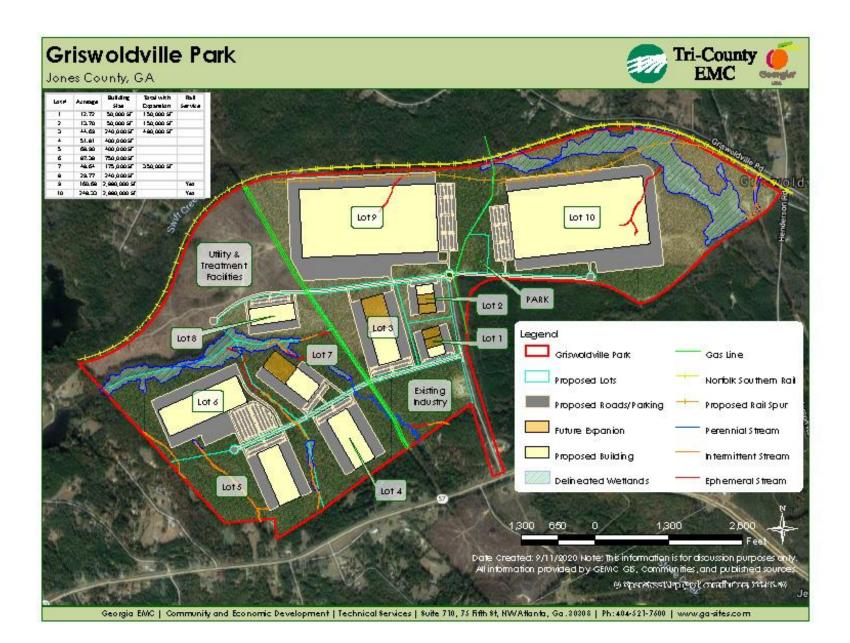
Drone Footage & Videography



Drone Footage | Live Demo

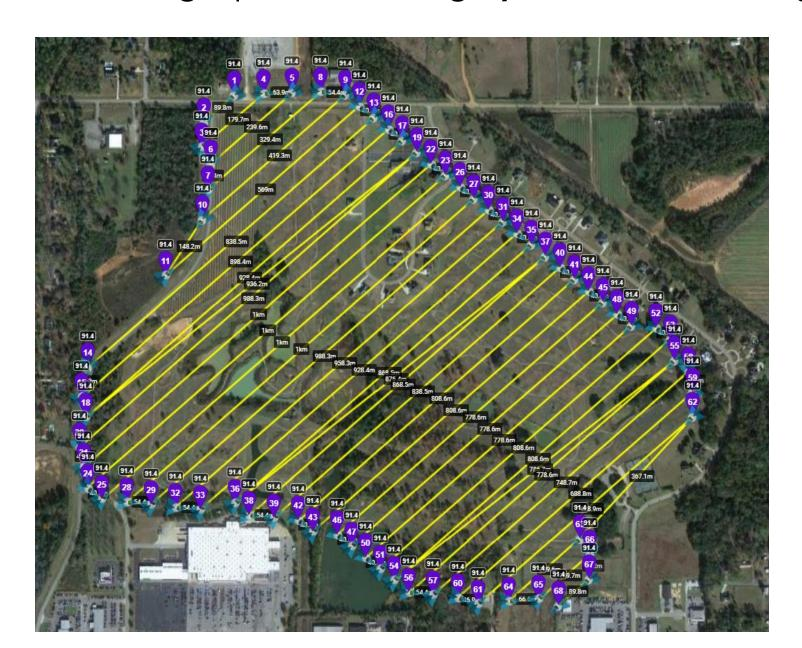


Site Planning: Conceptual Master Plan



Drone Footage | 3D Model

Drone Footage | Satellite Imagery & Terrain Modeling



Drone Footage | Satellite Imagery & Terrain Modeling





Virtual Tours & Story Maps



<u>Barnesville Business Park - Virtual Tour</u>



Questions?



Shaun Dodson | Manager Shaun.Dodson@GeorgiaEMC.com



Tim Bono | Landscape Architect
Tim.Bono@GeorgiaEMC.com